Why not....?
Share your Madriu-Perafita-Claror
valley experience on social media and
tag your photos with the hashtag
#wallmadriuperafitaclaror.

0

Good explorers use all their senses and all the available resources to capture their surroundings. With the help of adults, you can record your dreams, videos or photos with your mobile phone and also create some artistic drawings.

Use all your senses!

!noitoA


0

Discover me!

The forest larder.

The fruits and seeds of the plants we find along the way serve as food to many animals in the forest. Ask the adults that are helping you to identify what you've found and give them a name.

Choose the ones you've seen on your outing and paint some pictures.




Remember...

We respect the plants and fruits of the forest. The animals that live in the forest can't buy food from the supermarket.







Discover me!

Following in the footsteps of animals.

Open your eyes and ears. As you go, you can find traces and signs of the animals that live in the Madriu valley. Take photographs and stick them here.

Use the pairs game to find out which animals they belong to.

Did you know...

Foxes mark their territory by leaving their excrement in visible places. We might find it on paths or on stones. If they've eaten fruit, it may be reddish in colour.



Describe your experience.

Collect stones that you find on the path. Stick a photo of the result here. Look at these constructions up close and try building a wall using this technique.

So... are you up to the challenge?

The valley's inhabitants were experts in building using the dry stone technique.

Dry stone builders.

Discover me!

you've prepared at home! binoculars and the pairs game colouring crayons, a pair of Jon'll also need: a pencil and the way and sun protection. bottle, something to eat along comfy shoes, a full water ture, don't forget to wear/bring: To come with me on an adven-

out there! waiting for you

I took. I'll be

This is the route

T La Plana Road 🚺 Font Peixadera

copplestone path

S Communal cobblestone road

refuges holes Entremesaigues

La Plana Road

Font de Boïgot

Open your eyes and you'll discover my favourites hidey Will you help me find everything again?

Iti ni səlod

to take back to my den. My rucksack must have had walk, I realised that I'd lost everything I had collected valley and yesterday evening, when I came back from a My name is Mena and I'm a fox. I live in the Madriu

Hello explorer!

Be prepared!

Discover me!

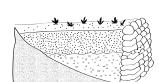
Landscape of springs, refuges and cabins.

Along the way, you'll have seen the imprint that the shepherds and farmers left on this landscape.

Do you know how to identify these constructions?

Connect the drawings to their names.





Did you know...

The region's early inhabitants chose this place with the astuteness of a fox. Why did they choose Entremesaigües?

I'll give you a clue: "I have no colour, I have no odour and in hot weather I make it cooler; who am I?"

REFUGE

COBBLESTONE ROAD

DRY STONE WALL TERRACE

Up, up and

Did you know...

The wood of the hazel tree is flexible and elastic. That's why shepherds use it to make their crooks. In olden times, it was attributed magical virtues. Sorceresses and magicians made their magic wands out of it!

Communal cobblestone road.

Grab a branch that you find on the floor and make

trees. Collect any leaves that you find on the ground

yourself a stick: it will help you on the climb.

and trace round them to conserve their shape.

Along the way, you'll have seen lots of **different**

